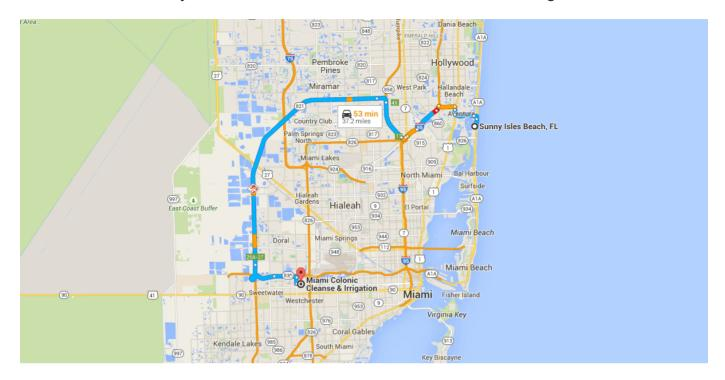


Directions from Sunny Isles Beach, FL to Miami Colonic Cleanse & Irrigation



o Sunny Isles Beach, FL

Get on I-95 S in Ives Estates from Collins

Ave, FL-856 W/William Lehman

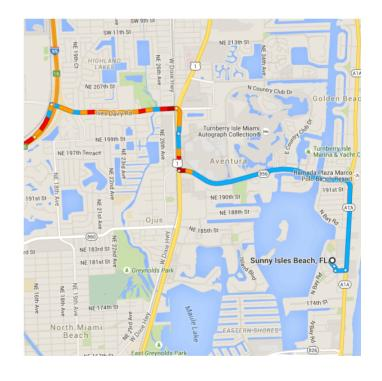
Causeway and NE 203rd St/Ives Dairy Rd

4.9 mi / 14 min Head southeast on 180th Dr 285 ft Slight right onto Atlantic Blvd 262 ft Turn left onto 178th St 3. 499 ft Turn left onto Collins Ave 0.6 mi Use the left 3 lanes to take the FL-856 W exit toward US-1/W Lehman Causeway 0.5 mi Continue onto FL-856 W/William Lehman Causeway 1.4 mi

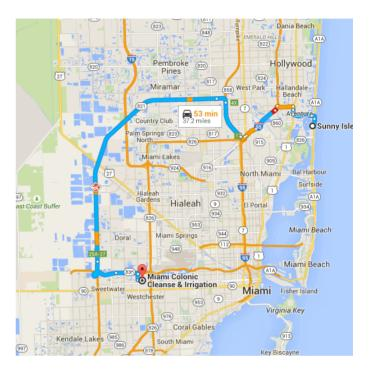
Use the right 2 lanes to turn right onto

0.4 mi

Biscayne Blvd

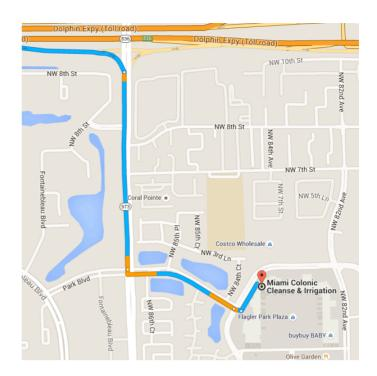


۳	8.	Use the right 2 lanes to take the Northeast 203rd Street W exit toward Ives Dairy Road/Interstate 95			
ኻ	9.	Use any lane to turn slightly left onto NE 203rd St/Ives Dairy Rd 1.2 mi			
*	10.				
Cor	ntinu	e on I-95 S . Take Florida's			
Turnpike, Florida 821 Toll S and FL-836 E					
to NW 87th Ave in Fontainebleau. Take					
the	NW	87th Ave exit from FL-836 E			
		31.5 mi / 30 min			
*	11.	Merge onto I-95 S			
7	12.	Keep right at the fork to stay on I-95 S, follow signs for US 441/Floridia 9/Florida 826/Florida Turnpike			
۲	13.				
7	14.	Keep right at the fork, follow signs for FL-826 W and merge onto FL-826 W			
<u>,</u> †	15.	Continue onto Florida's Turnpike A Toll road 3.0 mi			
۳	16.	Take exit 4X toward Homestead ▲ Toll road			
1	17.	Continue onto Florida 821 Toll S A Toll road			
۳	18.	Use the right 2 lanes to take exit 25A-27 to merge onto FL-836 E ▲ Toll road			
4	19.	▲ Toll road			
4	20.	Use the right lane to merge onto NW 87th Ave			



Continue on **NW 87th Ave** to your destination

		0.8 m	ni / 3 min
*	21.	Merge onto NW 87th Ave	_ 0.5 mi
4	22.	Turn left onto Park Blvd	- 0.3 mi
1	23.	Continue straight	= 0.31111 = 102 ft
4	24.	Turn left i Destination will be on the righ	.02.10
			_ 390 ft



Miami Colonic Cleanse & Irrigation

8315 West Flagler Street #28, Miami, FL 33144

These directions are for planning purposes only. You may find that construction projects, traffic, weather, or other events may cause conditions to differ from the map results, and you should plan your route accordingly. You must obey all signs or notices regarding your route.