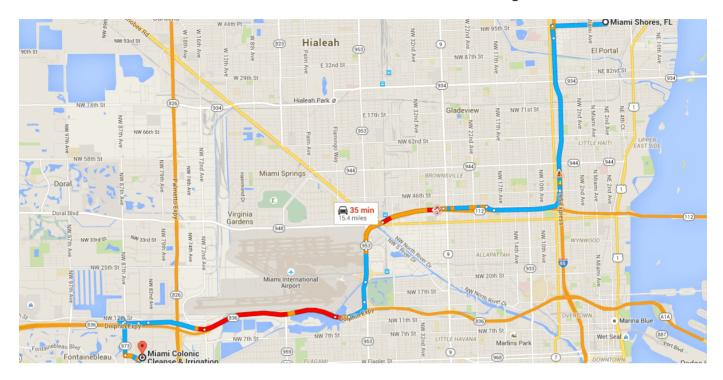


Directions from Miami Shores, FL to Miami Colonic Cleanse & Irrigation



o Miami Shores, FL

Get on I-95 S in Pinewood

1.3 mi / 4 min

1. Head south toward NE 95th St

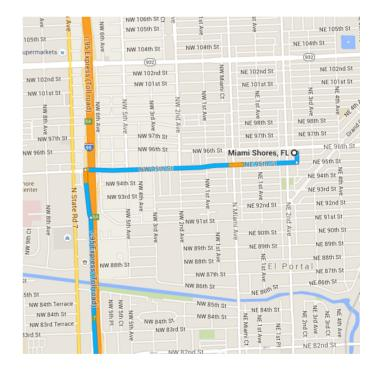
243 ft

2. Turn right onto NE 95th St

1.0 mi

3. Turn left to merge onto I-95 S toward

Downtown/Miami/Miami Int'l Airport



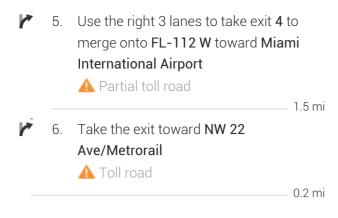
Continue on I-95 S to NW 41st St. Take the exit toward NW 22 Ave/Metrorail from FL-112 W

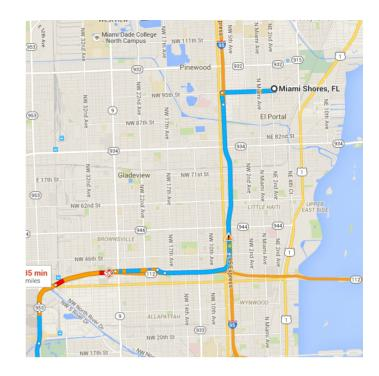
4.5 mi / 5 min

*

4. Merge onto **I-95 S**

0.2 mi





Get on FL-112 W

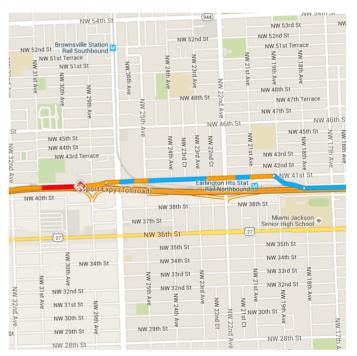
- 0.9 mi / 3 min

7. Slight left onto NW 41st St

8. Use the left lane to take the ramp onto FL-112 W

▲ Toll road

0.1 mi



Continue on FL-112 W to FL-953 S/NW 42nd Ave/Le Jeune Rd. Take the Le Jeune Rd S exit from FL-112 W

1.6 mi / 3 min



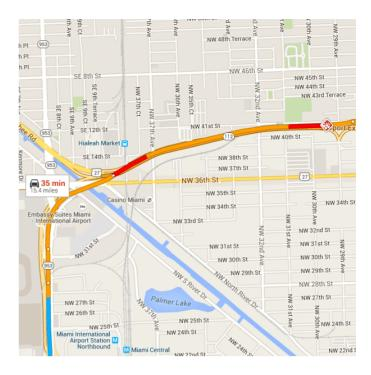
▲ Toll road

_ 1.1 mi

10. Use the left 2 lanes to take the Le Jeune Rd S exit

⚠ Toll road

0.5 mi



Get on FL-836 W in Miami from NW 12th St

- 1.9 mi / 4 min

14. Merge onto **NW 12th St** ______ 0.5 mi

↑ 15. Use the right 2 lanes to take the ramp onto FL-836 W

▲ Toll road

0.3 mi

Continue on FL-836 W to FL-973 S/NW 87th Ave. Take the Florida 836 exit from FL-836 W

_ 4.3 mi / 6 min

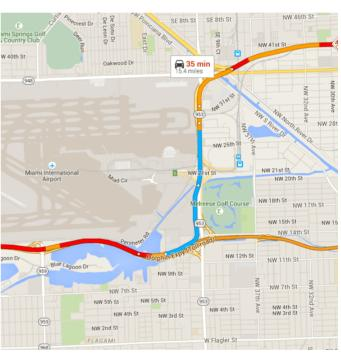
↑ 16. Merge onto FL-836 W

↑ Toll road

__ 2.5 mi

▶ 17. Keep right to stay on FL-836 W





1.1 mi
18. Use the 2nd from the right lane to stay on FL-836 W

A Toll road

0.2 mi

19. Take the Florida 836 exit

A Partial toll road

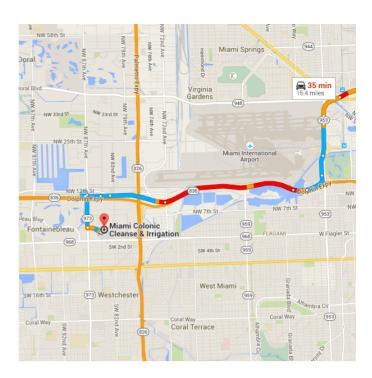
0.3 mi

20. Keep right, follow signs for FL-973

S/NW 87th Ave

0.3 mi

390 ft



Follow FL-973 S/NW 87th Ave and Park Blvd to your destination in Fontainebleau

21. Continue onto FL-973 S/NW 87th Ave

— 0.6 mi

22. Turn left onto Park Blvd

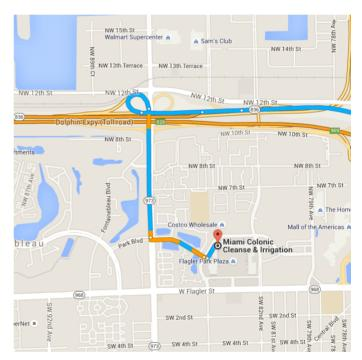
— 0.3 mi

23. Continue straight

— 102 ft

24. Turn left

1 Destination will be on the right



Miami Colonic Cleanse & Irrigation

8315 West Flagler Street #28, Miami, FL 33144

These directions are for planning purposes only. You may find that construction projects, traffic, weather, or other events may cause conditions to differ from the map results, and you should plan your route accordingly. You must obey all signs or notices regarding your route.